Appendix A.5.3.1

Karst Survey

Galway County Council N6 Galway City Ring Road Karst Survey Report

GCOB-4-03-0-6.2.8_010

Issue 3 | 26 July 2018

This report takes into account the particular instructions and requirements of our client.

It is not intended for and should not be relied upon by any third party and no responsibility is undertaken to any third party.

Job number 233985-00

Ove Arup & Partners Ireland Ltd

Arup

Corporate House City East Business Park Ballybrit Galway H91 K5YD Ireland www.arup.com



Document Verification



Job title Document title		N6 Galway	City Ring Road		Job number 233985-00
		Karst Survey Report		File reference	
Document	ref	GCOB-4-03	3-0-6.2.8_010		
Revision	Date	Filename	GCOB-4-03-03-	-6.2.8_010.docx	
Issue 1	27 Feb 2015	Description	Issue 1		
			Prepared by	Checked by	Approved by
		Name	Alison Orr	Les Brown	Eileen McCarthy
		Signature	Alisan Car	Mr.	Eileen Mc Carthy.
	22 Feb 2018	Filename Description	GCOB-4-03-03- Issue 2	-6.2.8_010.docx	
			Prepared by	Checked by	Approved by
		Name	Alison Orr	Les Brown	Eileen McCarthy
		Signature	Alisan Oak	Mr.	lileen McCorthy.
Issue 3	26 Jul 2018	Filename Description	GCOB-4-03-03-6.2.8_010.docx Issue 3		
			Prepared by	Checked by	Approved by
		Name	Alison Orr	Les Brown	Eileen McCarthy
		Signature	Alisan Oak	Hom	lileen McCarthy.
		Filename			,
		Description			
			Prepared by	Checked by	Approved by
		Name			
		Signature			
		I	Issue Doc	cument Verification wit	th Document

Contents

			Page
1	Introd	duction	1
2	Backg	ground	1
3	Metho	odology	1
	3.1	Desk Based Study	2
	3.2	Field survey	2
	3.3	Limitations	3
4	Resul	ts	3
	4.1	Confirmed Karst Features	4
	4.2	Confirmed as not karst	4
	4.3	Feature not present	5
	4.4	Unable to access feature	5
5	Sumn	nary	5

Appendix A

Figures

Appendix B

Karst Database

Executive Summary

This report documents the findings of a karst survey undertaken for the limestone region that underlies the eastern part of the Galway City Ring Road (GCRR). The objectives of the study are to identify the spatial distribution of karst features and to describe their form.

This report of June 2016 (GCOB-4-03-03-2.2.8_013) is an update of the original January 2015 desk study and site walkover issue of the report (GCOB-4-03-03-6.2.8_010 Karst Study Report), which incorporates findings from additional walkover surveys and ground investigations undertaken during 2015 and 2016.

In total 116 (No.) karst features have been identified within the limestone terrain of the project area. The features identified include enclosed depressions (dolines), springs, turloughs, stream sinks, estavelles and superficial solution features and one cave. All karst features recorded are presented in the karst database (presented as **Appendix B**).

1 Introduction

A study of karst landforms was carried out as part of the hydrogeological investigation for Galway City Ring Road (GCRR). The purpose of the study was to develop an understanding of the groundwater flow regime with emphasis on identifying areas where groundwater was emergent, which is where groundwater dependency is likely to exist either for supply or by habitats.

The initial karst study was undertaken before route selection stage. During investigations following route selection additional features were identified and included. This is the final report on the karst survey for GCRR and is an updated version of the initial study produced in January 2015.

2 Background

The eastern side of the GCRR study area is underlain by Visean Undifferentiated Limestone, which is classified by the Geological Survey of Ireland (GSI) as a regionally important karst aquifer (Rkc). The landscape has numerous karst landforms and includes springs and turloughs that are often associated with groundwater dependant terrestrial ecosystems (GWDTEs). Turloughs and springs, in particular, are indicative of pathways of preferential flow within a limestone aquifer. To the author's knowledge there are no previous studies (for example of tracer testing) published in the project area.

3 Methodology

The karst study involved a desk based study which was carried out in October 2014 and a field survey carried out in October and November 2014. This was followed up in 2015 and 2016 with further field visits and ground investigations.

3.1 Desk Based Study

Karst features were identified from the following sources:

- Geological Survey of Ireland karst database (<u>www.dcenr.gov.ie</u>)
- OSI Historic 6" Map (maps.osi.ie)
- GCRR ecological surveys
- Lidar Map (Office of Public Works)
- Bing Maps (www.bing.com/maps/)
- Google Maps (maps.google.ie)
- Ordnance Survey of Ireland Waterline Map (courtesy of Geological Survey of Ireland)
- EIS N6 Galway City Outer Bypass Vol 2 2006
- Ryan Hanley (2010) Study to Identify Practical Measures to Address Flooding on the Clare River Volume 1 Report

Features were identified within the study area and in the surrounding area. Only features identified within the study area are included in this report, with the exception of seven springs, which is located on the project border.

3.2 Field survey

Karst features identified during the desk based study were visited during the field survey. Additional karst features identified while onsite were also included in this study. The following features were noted for each karst feature during the field survey:

- Feature type
- GPS coordinates
- Status of feature identified initially in desk study or field and if there were problems with the identification, e.g. heavily vegetated areas can hinder identification of features.
- Feature dimensions
- Presence of water
- Elevation of ground surface / water surface where applicable
- Water quality parameters where water was present (temperature, electrical conductivity and pH)
- Local knowledge
- Photos

During the initial stage of the survey, in October 2014, groundwater levels were relatively low. As a result of the low water levels it was not possible to detect the presence of some features, i.e. seasonal springs, losing streams, seasonal stream sinks. These features were revisited and assessed following wetter weather in November 2014 when groundwater levels were higher.

During October 2014 a number of turloughs remained dry, likely a consequence of a very dry September. The turloughs were revisited in November 2014 when the water levels were considerably higher and many of the turloughs contained water. Visiting karst features such as turloughs and springs during low water levels allows the dimensions and potential sinks to be identified. Higher water level conditions allowed water quality measurements to be recorded and the confirmation of groundwater contribution to the feature.

3.3 Limitations

A number of limitations are associated with the method employed:

- The urban environment of Galway City was a hindrance to the identification of natural karst features. Much of the urban area is covered in hard-standing and buildings and may not reflect the natural topography. Furthermore, manmade landscaping can be mistaken for being karst landforms.
- The identification of naturally occurring karst features in areas of landscaping (e.g. Glenlo Abbey Golf Course) often made it difficult to distinguish between natural and landscaped.
- Large depressions with shallow bases are difficult to identify from lidar where the contrast in elevation is only slight.
- The variability in the groundwater level can change rapidly in karst aquifers.
 Springs, stream sinks and turloughs characteristically have variable flows and levels and as such seasons can have a significant influence on their characteristics.

4 Results

The desk study identified a total of 178 potential karst landforms within the study area. During the field survey a total of 79 karst features were confirmed as karst (49 initially identified at the desk study phase and a further 30 during the field survey). A total of 71 features identified at the desk study stage were found not to be karst on inspection.

Of those not confirmed a total of 37 karst features identified at the desk study stage were not able to be accessed and a total of 14 were not found. Access issues were due to locked gates or the sites being too overgrown as well as health and safety concerns from livestock.

Desk and field data for those karst features confirmed are described individually in **Appendix B**. Also, included in **Appendix B** are the desk study data for those features that could not surveyed on-site due to access issues. Together these karst features form the project karst database and referred to as a 'K' reference number (e.g. K1). All karst features in **Appendix B** are also presented in **Figure 1** (at the rear of this report).

The breakdown of all features identified during the desk study, whether confirmed in the field karst, confirmed as not being karst, not present or not being able to be surveyed are presented in **Table 1**.

Table 1: Summary of desk and field survey results

Results from desk and field survey	Number of Features
Confirmed as karst	79
Confirmed as not karst	85
Not present	13
Access issue	37

Further detail is provided below on the results of the field survey from features identified during the desk study.

4.1 Confirmed Karst Features

Potential features were identified during the desk study and then investigated in the field. As an example, **Figure 1a** presents the lidar image showing two clear circular shapes interpreted as likely karst landforms but also shows multiple surrounding features that are less clear. The potential features (K57 and K59) were visited and confirmed as enclosed depressions during the field survey. Survey of the surrounding features also confirmed three further enclosed depressions (K61, K62 and K64) as shown in **Figure 1b**.

The desk study methodology used is a valid tool for identifying likely karst features. However, this study shows that there is a need for follow up by field visits following the desk study to confirm features but also make field observations.

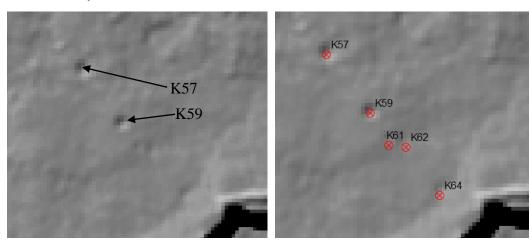


Figure 1a (left) lidar image showing two potential enclosed depressions identified from the desk study, **2b** (right) karst features confirmed during field survey

4.2 Confirmed as not karst

Figure 2a shows the lidar image of three potential enclosed depression identified from the desk study. During the site visit K88 was confirmed to be an enclosed depression, however, onsite inspection K80 and K84 were found to be mounds and therefore classified as not karst (Figure **2b**).

Other features listed as not karst during this survey include a feature at Doughiska referred to as a turlough by GSI database. The listed feature at Doughiska does not have the form of a turlough, in that it does not form a depression but also that there

was no standing water observed during the winter of 2014/2015 or 2015/16. Local observations have been made of historical flooding at the location and the surrounds during intense rainfall. There has been significant drainage implemented is this area in the last decade, which has likely reduced surface ponding.

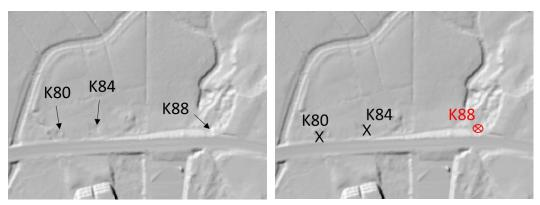


Figure 2a (left) lidar image showing three potential enclosed depressions identified from the desk study, **2b** (right) the field survey confirmed enclosed depression K88 (red circle) but also proved that K80 and K84 (black crosses) were not karst.

4.3 Feature not present

Of those karst features listed by the GSI database a total of 12 (No.) springs were classified as not present. Consultation on site with local residents indicate that in all cases these springs were historical shallow dug wells into subsoil (generally greater than 50yrs ago) for domestic or farm use. These wells have since been disused with the introduction of mains water supply and subsequently fallen into disrepair and subsequently been covered over or buried so that there is no longer a trace of them.

4.4 Unable to access feature

Features were classified as 'access issues' where the following situations were encountered:

- Dense vegetation prevented access to the area or covered the potential feature to an extent that it could not be confirmed or discounted
- The feature was in a highly landscaped area and could have been covered or buried
- Access was prevented due to high walls and locked gates
- Features were located beneath existing buildings
- Livestock prevented access

5 Summary

Karst features confirmed by this survey include enclosed depressions (dolines), estavelles, springs, turloughs, superficial solution features, one swallow hole (stream sink), features and one cave. Karst features that have historically been hand dug as wells are also included. The numbers of these features in the final karst database are detailed below in **Table 2**.

Galway County Council N6 Galway City Ring Road
Karst Survey Report

Of those features identified from the GSI database but not found in the field the most common were those identified as springs. In almost all cases the features identified as springs were abandoned hand dug wells. These features were not located within karst features, rather were shallow wells hand dug in subsoil but had later been buried or covered as abandonment.

Table 2: Type of karst features identified within the study area

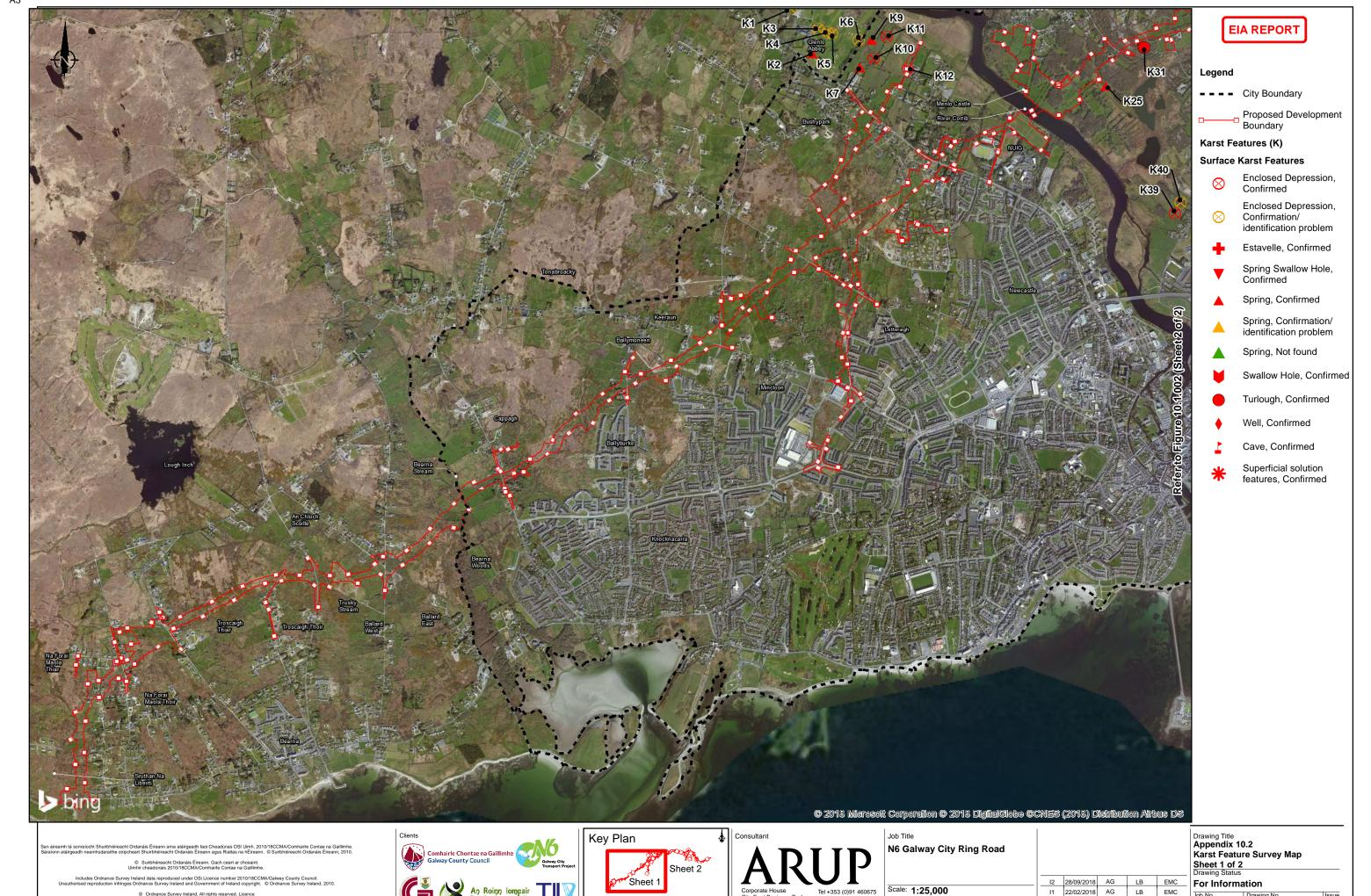
Feature Type	Confirmed karst	Access Issue
Cave	1	0
Enclosed depression	50	32
Estavelle	3	0
Spring	16	5
Superficial solution features	3	0
Swallow hole	1	0
Turlough	3	0
Well*	2	0

^{*}Used to identify those karst features that have historically been modified and used as wells. These features are often doline features that have been hand dug to deepen and commonly have a dry stone wall surround. These features are no longer used as a water source.

Appendix A

Figures

A1



22/02/2018 AG

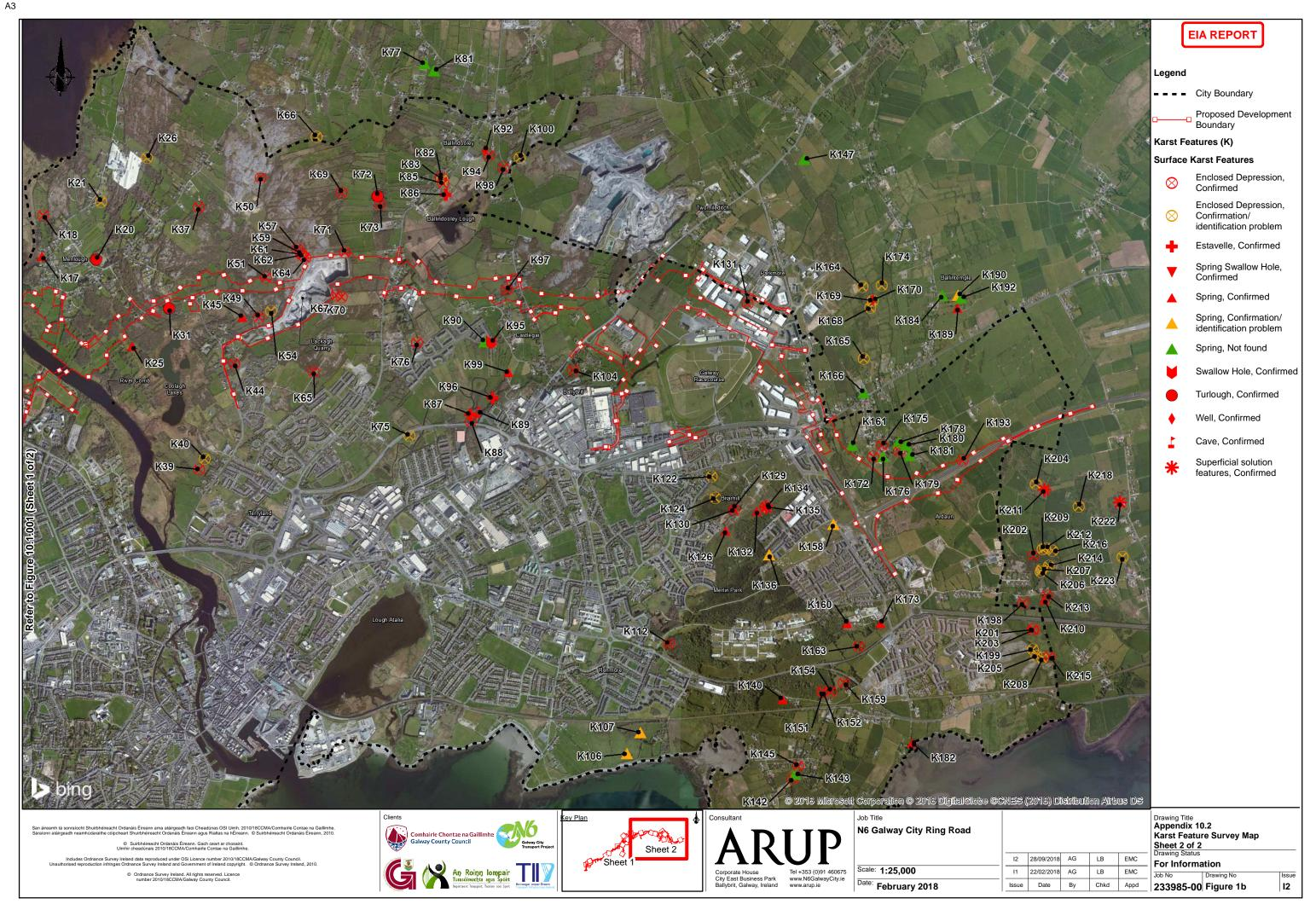
Date By

Date: February 2018

EMC

Appd 233985-00 Figure 1a

Chkd



Appendix B

Karst Database

B1

Feature ID	K1	
Feature type	Enclosed depression	
Coordinates	526676, 728520	
Source	Lidar:	
	Bing Maps:	
	Glenlo Abbey Golf Course	
Field survey date	21/10/2014	
Field survey status	Confirmation/identification problem	
Water present	No	
Additional	Within golf course. Area too landscaped to confirm presence of karst	
Information	feature	
Site photo	Not available	

Feature ID	K2
Feature Type	Spring
Coordinates	526837, 728183
Source	Lidar and OSI water line:
	Bing Maps:
	Other sources: aerial photography
Field survey date	21/10/2014
Field survey status	Confirmed
Water present	Yes
Additional	Spring discharging into large pond. Drain also discharges into the pond.
Additional	- 1 201118 OPCHALANDE HILO PALSE DONO: DESIGNACION DE COMO LOS CONTRACTORES DO CONTRACTORES DO COMO LOS CONTRACTORES DO CONTRACTORES DO COMO LOS CONTRACTORES DO CONTRACTORES DO COMO LOS CONTRACTORES DO CONTRACTORE



Feature ID	К3
Feature type	Enclosed depression
Coordinates	526879, 72836
Source	Lidar:
	Bing Maps:
	Gircular Road Other sources: aerial photography
Field survey date	21/10/2014
Field survey date	Confirmation/identification problem
	No
Water present Additional	
	Within golf course. Area too landscaped to confirm presence of karst
Information	feature

Not available

Feature ID	К4	
Feature type	Enclosed depression	
Coordinates Source	526952, 728343 Lidar:	
	Bing Maps: Glenlo Abbey Golf Course Other sources: aerial photography	
Field summer: data	Other sources: aerial photography	
Field survey date	21/10/2014	
Field survey status	Confirmation/identification problem	
Water present	No	
Additional	Within golf course. Area too landscaped to confirm presence of karst	
Information	feature	
Site photo	Not available	

Feature ID	K5	
Feature type	Enclosed depression	
Coordinates	526985, 728332	
Source	Lidar:	
	Bing Maps:	
	Glenlo Abbey	
	Other sources: aerial photography	
Field survey date	21/10/2014	
Field survey status	Confirmation/identification problem	
Water present	No	
Additional	Within golf course. Area too landscaped to confirm presence of karst	
Information	feature	
Site photo	Not available	

Feature ID	K6	
Feature type	Enclosed depression	
Coordinates	527186, 728282	
Source	Lidar and OSI water line:	
	Bing Maps:	
	Other sources: aerial photography	
Field survey date	21/10/2014	
Field survey status	Confirmation/identification problem	
Water present	No	
Additional Information	Within golf course. Area too landscaped to confirm presence of karst	
	feature	
Site photo	Not available	

Feature ID	K7
Feature type	Spring
Coordinates	527195, 728079
Source	Field Survey
Field survey date	20/10/2014
Field survey status	Confirmed
Water present	Yes
Additional	
Information	

Feature ID	К9
Feature type	Spring
Coordinates	527285, 728284
Source	Field Survey
Field survey date	20/10/2014
Field survey status	Confirmed
Water present	Yes
Additional Information	
Site photo	

Feature ID	K10	
Feature type	Enclosed depression	
Coordinates	527301, 728143	
Source	Field Survey	
Field survey date	20/10/2014	
Field survey status	Confirmed	
Water present	No	
Additional	1 m diameter small enclosed depression, base contains loose rocks	
Information		
Site photos		

Feature ID	K11	
	Enclosed depression	
Source	Enclosed depression 527396, 728307 Lidar: Bing Maps:	
	Other sources: aerial photography 20/10/2014	
,	Confirmed	
Water present	No	
	15m diameter enclosed depression.	
	15m diameter enclosed depression.	



Feature ID	K12	
Feature type	Enclosed depression	
Coordinates		
	Enclosed depression 527555, 728068 Lidar: Bing Maps:	
	Other sources: aerial photography	
Field survey date	21/10/2014	
Field survey status	Confirmed	
Water present	No	
Additional	20m diameter enclosed depression with gently slopped sides.	
Information		



Feature ID	K15	
Feature type	Enclosed depression	
Coordinates	527954, 728876	
Source	Lidar:	
	Bing Maps:	
	blig Maps.	
	Other requirement a sign what a graphy	
	Other sources: aerial photography	
Field survey date	17/10/2014	
Field survey status	Confirmation/identification problem	
Water present	No	
Additional	Cannot locate. Dense vegetation	
Information	Note: 2011	
Site photo	Not available	

Feature ID	K17	
Feature type	Spring	
Coordinates	528345, 728630	
Source	Field Survey	
Field survey date	17/10/2014	11/11/2014
Field survey status	Confirmed	Confirmed
Water present	Yes	Yes
	Electrical conductivity: 520 uS/cm	Electrical conductivity: 622 uS/cm
	Temperature: 13.8 °C	Temperature: 12 °C
	pH: 7.83	pH: 6.87
Water elevation	n/a	6.12 mAOD
Additional	Constructed pond (2 m diameter) covered in algae surrounded by	
Information	constructed stone wall beside path.	
Site photos		Maria Maria Maria





Feature ID	K18	
Feature type	Enclosed depression	
Coordinates	528356, 728948	
Source	Lidar:	
Journe	Bing Maps:	
	Other sources: aerial photography	
Field survey date	17/10/2014	
Field survey status	Confirmed	
Water present	Yes	
	Electrical conductivity: 350 uS/cm Temperature: 14.2 °C pH: 8.72	
Additional	Water logged depression in field.	
Information	1.3.2	





Feature ID	K20		
Feature type	Turlough		
Coordinates	528764, 728605		
Source	Scott Cawley ecology survey		
Source	Lidar:		
	Bing Maps:		
	Other sources: aerial photography		
Field survey date	17/10/2014	11/11/2014	
Field survey status	Confirmed	Confirmed	
Water present	No	Yes Electrical conductivity: 481 uS/cm Temperature: 9.8 °C pH: 7.64	

Water elevation	10.42 mAOD
Additional	A plug hole was not found
Information	
Site photos	
17/10/2014	
	THE RESERVE THE PROPERTY OF THE PARTY OF THE
	Better Andrew Control of the Control

Site Photos 11/11/2014





Feature ID	K21
Feature type	Enclosed depression
Coordinates	528803, 729053
Source	Lidar:
	Bing Maps:
	Other sources: aerial photography
Field survey date	17/10/2014
Field survey status	Confirmation/identification problem
Water present	No
Additional	Area covered in briars and vegetation preventing access.
Information	





Feature ID	K25	
Feature type	Spring	
Coordinates	529045, 727934	
Source	Lidar and OSI water line:	
	8: 14	
	Bing Maps:	
Field survey date	17/10/2014	12/11/2014
Field survey status	Confirmed	Confirmed
Water present	Yes Electrical conductivity: 490 uS/cm Temperature: 10.4 °C pH: 7.74	Yes Electrical conductivity: 480 uS/cm Temperature: 10.7 °C pH: 7.31
Water elevation		Water level elevation: 6.06 mAOD Elevation was recorded where the water is discharging beneath briars.

Additional Stream channel from spring location contains considerable vegetation. Information Flow not measurable due to thick vegetation within channel Flow from spring discharge point was audible on the 12/11/2014. Site photo Spring discharge location Spring discharge channel containing thick vegetation

K31
Turlough
529332, 728227
Scott Cawley Ecologists Surveys
Lidar:
Bing Maps:
Coolagh Road

Field survey date	17/10/2014
Field survey status	Confirmed
Water present	No
Additional Information	Turlough is divided in two parallel sections with relatively well defined edges. The elevation of the eastern section is lower than the western section. A potential plug hole evident in the upper western section






K37
Enclosed depression
529562, 729011
Field Survey
23/10/2014
Confirmed
No
Very shallow depression
Approx. 20m x 19 m
Not available

Feature ID	K39
Feature type	Enclosed depression
Coordinates	529566, 726981
Source	Lidar:
	Bing Maps:
Field survey date	20/10/2014
Field survey status	Confirmed
Water present	No
Additional Information	30 m diameter enclosed depression. However this feature is questionable as there may be disposal of material to the east of the depression.






	Fueless decreasion
	Enclosed depression
Coordinates	529607, 727062
	Lidar:
	Bing Maps:
	20/10/2014
	Confirmation/identification problem
	Unknown
	May be enclosed depression but access inhibited by dense vegetation
Information	, , , , , , , , , , , , , , , , , , , ,



Feature ID	K44
Feature type	Enclosed depression
Coordinates	529836, 727798
Source	Lidar:



Bing Maps:



Field survey date	16/10/2014
Field survey status	Confirmed
Water present	No
Additional	Small depression with rock exposed
Information	Approx. 2 m diameter and 1 m depth




Feature ID	K45
Feature type	Spring
Coordinates	529900, 728162
Source	Lidar and OSI water line:
	Bing Maps:
Field survey date	16/10/2014
Field survey status	Confirmed
Water present	Yes Electrical conductivity: 680 uS/cm Temperature: 15.1 °C pH: 7.28
Additional	
Information	






Feature ID	К49
Feature type	Enclosed depression
Coordinates	530028, 728162
Source	Lidar:
	Bing Maps:
Field survey date	16/10/2014
Field survey status	Confirmed
Water present	No
Additional	Exposed rock at northern side and gentle slope on Southern side
Information	Approx. 20 m diameter 2 m depth



Feature ID	K50
Feature type	Enclosed depression
Coordinates	530041, 729241
Source	Lidar:
	Bing Maps:
Field survey date	16/10/2014
Field survey status	Confirmed
Water present	No
Additional	Slight enclosed depression which may be filled in
Information	Singific enclosed depression which may be filled in
miorination	



Feature ID	K51
Feature type	Enclosed depression
Coordinates	530084, 728466
Source	Lidar:
	Bing Maps:
Field survey date	16/10/2014
Field survey status	Confirmed
Water present	No
Additional	Very small enclosed depression plug hole not obvious but probably due
Information	to covering of moss



Feature ID	K54
Feature type	Enclosed depression
Coordinates	530120, 728208
Source	Lidar:
	Bing Maps:
Field survey date	16/10/2014
Field survey status	
144	

Could not locate. Unpredictable Livestock in field and appears very

overgrown where the feature is located.

No

Water present

Additional Information



Feature ID	K57
Feature type	Enclosed Depression
Coordinates	530327, 728691
Source	Lidar:
	Bing Maps:
Field survey date	16/10/2014
Field survey status	Confirmed
Water present	No
Additional	Approx. 5m diameter 0.5 m depth
Information	TAPE ON SITE GIGHT CO.S III deptil
Site photo	Not available
Site piloto	INOL available

Feature ID	К59
Feature type	Enclosed Depression
Coordinates	530352, 728656
Source	Lidar:
	Bing Maps:
Field survey date	16/10/2014
Field survey status	Confirmed
Water present	No
Additional	Enclosed depression is in line of depressions running EW
Information	Enclosed depression is in fine of depressions fulfilling Lvv
Site photo	Not available
אונב אווטנט	INOL AVAIIANIE

Feature ID	K61
Feature type	Enclosed Depression
Coordinates	530360, 728644
Source	Field Survey
Field survey date	16/10/2014
Field survey status	Confirmed
Water present	No
Additional	Approx. 1m diameter Enclosed depression is in line of depressions
Information	running EW
Site photo	

Feature ID	K62
Feature type	Enclosed Depression
Coordinates	530369, 728642
Source	Field Survey
Field survey date	16/10/2014
Field survey status	Confirmed
Water present	No
Additional	Approx. 2m diameter and less than 0.5 m in depth. Enclosed depression
Information	is in line of depressions running EW
Site photo	

Feature ID	K64
Feature type	Enclosed Depression
Coordinates	530386, 728617
Source	Field Survey
Field survey date	16/10/2014
Field survey status	Confirmed
Water present	No
Additional	Approx. 2m diameter and less than 0.5 m in depth. Enclosed depression
Information	is in line of depressions running EW
Site photo	

Feature ID	K65
Feature type	Enclosed Depression
Coordinates	530452, 727738
Source	Lidar:
	Bing Maps:
Field survey date	16/10/2014
Field survey status	Confirmed
Water present	No
Additional	2 depressions 3 m diameter and 1 m diameter less than 0.5 m depth.
Information	Larger depression is filled with a fire pit



Feature ID	K66
Feature type	Enclosed Depression
Coordinates	530474, 729558
Source	Lidar:
	Bing Maps:
Field survey date	17/10/2014
Field survey status	Confirmation/identification problem
Water present	Unknown
Additional	Circle of brambles. Looks like a dip in the middle but covered in brambles
Information	preventing access.



Feature ID	K67
Feature type	Enclosed Depression
Coordinates	530629, 728329
Source	Lidar:
	A STATE OF THE PARTY OF THE PAR



Bing Maps:



Field survey date	21/10/2014
Field survey status	Confirmed
Water present	No
Additional	Numerous boulders in depression
Information	Approx. 20 x 10m diameter and depth of 2m

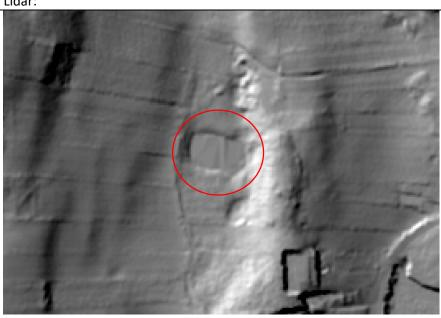


Feature ID	K69
Feature type	Enclosed depression
Coordinates	530669, 729123
Source	Field Survey
Field survey date	16/10/2014
Field survey status	Confirmed
Water present	No
Additional	Two adjacent enclosed depressions; 10 x 30m diameter and 5m
Information	diameter
Site photo	

Feature ID	К70
Feature type	Enclosed depression
Coordinates	530671, 728317
Source	Field Survey
Field survey date	21/10/2014
Field survey status	Confirmed
Water present	No
Additional	15 x 3 m diameter enclosed depression
Information	Possibly filled in depression
Site photo	

Feature ID	K71
Feature type	Enclosed depression
Coordinates	530694, 728662
Source	Field Survey
Field survey date	16/10/2014
Field survey status	Confirmed
Water present	No
Additional	2m by 4m along slope line
Information	Small depression near top of slope contains exposed rock
Site photo	

Feature ID	K72
Feature type	Turlough
Coordinates	530946, 729099
Source	Scott Cawley Ecologists Surveys
	Lidar:





Field survey date	12/11/2014
Field survey status	Confirmed
Water present	Yes
	Electrical conductivity: 513 uS/cm
	Temperature: 9.2 °C
	pH: 7.37
Water elevation	14.13 mAOD

Additional Turlough visited while in flood
Information Estimated highest extend of water is 15.37 mAOD measured in adjacent field

Site photo





Feature ID	K73
Feature type	Enclosed depression
Coordinates	530964, 729035
Source	Lidar:





Field survey date	12/11/2014
Field survey status	Confirmed
Water present	No
Ground level	15.46 mAOD, Estimated elevation. Elevation not recorded within feature
elevation	due to tree coverage. Elevation reading taken 20 m south and approx
	1m higher elevation (actual recorded elevation was 16.456)
Additional	Area mossy and covered with trees
Information	
Site photo	



Feature ID	K75
Feature type	Enclosed Depression
Coordinates	531193, 727242
Source	Lidar:





Field survey date	22/10/2014
Field survey status	Confirmation/identification problem
Water present	Unknown
Additional	Cannot access depression. Access hindered due to dense vegetation.
Information	



Feature ID	К76
Feature type	Enclosed Depression
Coordinates	531254, 727960
Source	Lidar:
	Bing Maps:
Field survey date	20/10/2014
Field survey status	Confirmed
Water present	No
Additional	10m diameter 4m depth.
- 4	con all all all all all all all all all al

Steep sides with exposed rock

May also be as result of rock excavation

Information


Site photo

Feature ID	К77
Feature type	Spring
Coordinates	531312, 730126
Source	GSI Database: Well survey carried out by Bride Naughton GSI 1972. Results Found 1 Clear Karsture No: 1123SEK010 Feature Npe: SPRIIG Feature Npe: SPRIIG Feature No: ALWAY Grid Accuracy (metres): to within 20 m Stratigraphical Unit: BURREN LIMESTONE Lithology: Limestone, dean (=80% Cacco), beature Stratigraphical Unit: BURREN LIMESTONE Lithology: Limestone, dean (=80% Cacco), beature Stratigraphical Unit: BURREN LIMESTONE Lithology: Limestone, dean (=80% Cacco), beature Stratigraphical Unit: BURREN LIMESTONE Lithology: Limestone, dean (=80% Cacco), beature Stratigraphical Unit: BURREN LIMESTONE Lithology: Limestone, dean (=80% Cacco), beature Stratigraphical Unit: BURREN LIMESTONE Lithology: Limestone, dean (=80% Cacco), beature Stratigraphical Unit: BURREN LIMESTONE Lithology: Limestone, dean (=80% Cacco), beature Stratigraphical Unit: BURREN LIMESTONE Lithology: Limestone, dean (=80% Cacco), beature Stratigraphical Unit: BURREN LIMESTONE Lithology: Limestone, dean (=80% Cacco), beature Stratigraphical Unit: BURREN LIMESTONE Lithology: Limestone, dean (=80% Cacco), beature Stratigraphical Unit: BURREN LIMESTONE Lithology: Limestone, dean (=80% Cacco), beature Stratigraphical Unit: BURREN LIMESTONE Lithology: Limestone, dean (=80% Cacco), beature Stratigraphical Unit: BURREN LIMESTONE Lithology: Limestone, dean (=80% Cacco), beature Stratigraphical Unit: BURREN LIMESTONE Lithology: Limestone, dean (=80% Cacco), beature Stratigraphical Unit: BURREN LIMESTONE Lithology: Limestone, dean (=80% Cacco), beature Stratigraphical Unit: BURREN LIMESTONE Lithology: Limestone, dean (=80% Cacco), beature Stratigraphical Unit: BURREN LIMESTONE Lithology: Limestone, dean (=80% Cacco), beature Stratigraphical Unit: BURREN LIMESTONE Lithology: Li
Field survey date	12/11/2014
Field survey status	Cannot locate
Water present	n/a
Additional Information	
Site photo	n/a

Feature ID	K81
Feature type	Spring
Coordinates	531384, 730074
Source	GSI Database: Well survey carried out by Bride Naughton GSI 1972.
	Results Found 1 Clear Karst Landforms Feature No.: 1123SEK009 Feature Type: SPRING Feature Name: Null Easting: 131550 Northing: 230110 Townland: CARROWBROWNE County: GALWAY Grid Accuracy (metres): to within 20 m Stratigraphical Unit: BURREN LIMESTONE Lithology: Limestone, clean (>=90% CaC03), bedded Comments: Data Source: Well survey carried out by B.Naughton GSI 1972.
Field survey date	12/11/2014
Field survey status	Cannot locate
Water present	n/a
Additional	
Information	
Site photo	n/a

	·	
Feature ID	K82	
Feature type	Enclosed depression	
Coordinates	531437, 729244	
Source	Field Survey	
Field survey date	16/10/2014	
Field survey status	Confirmed	
Water present	No	
Additional	10 m diameter.	
Information	Possible enclosed depression slightly questionable	
Site photo		

Feature ID	K83
Feature type	Enclosed depression
Coordinates	531449, 729223
Source	Lidar:





Field survey date	12/11/2014
Field survey status	Confirmation/identification problem
Water present	Unknown
Additional	Could not access very overgrown
Information	
Site photo	



Feature ID	K85
Feature type	Enclosed depression
Coordinates	531456, 729194
Source	Field Survey
Field survey date	16/10/2014
Field survey status	Confirmed
Water present	No
Additional	10 m diameter semicircle intercepted by wall/road (N84).
Information	Possible enclosed depression slightly questionable as it could be as a
	result of excavation for N84 road construction
Site photo	

Feature ID	K86		
Feature type	Estavelle		
Coordinates	531476, 729108	531476, 729108	
Source	EIS N6 Galway City Outer Byp	pass Vol 2 2006	
Field survey date	16/10/2014	16/10/2014 11/11/2014	
Field survey status	Confirmed	Confirmed	
Water present	No	Yes	
		Electrical conductivity: 590 uS/cm	
		Temperature: 9 °C	
		pH: 7.52	
		No flow to permit flow measurement	
Water elevation	n/a	8.927	
Additional	Drain runs from estavelle location near break in slope towards		
Information	Ballindooley lough		
Site photo	Estavelle location		






Shallow ditch running between the estavelle and Ballindooley Lough:



Feature ID	K87
Feature type	Estavelle (Pollavurleen West)
Coordinates	531666, 727406
Source	GSI Database: Well survey carried out by Bride Naughton GSI 1972.
	Lidar:





Field survey date	22/10/2014	12/11/2014
Field survey status	Confirmed	Confirmed
Water present	Yes	Yes

	Floridad and all the 220 G/cm	Florida Land at the 704 Char
	Electrical conductivity: 320 uS/cm	Electrical conductivity: 781 uS/cm
	Temperature: 11.4 °C	Temperature: 10.3 °C
	pH: 7.76	pH: 7.5
	Flow direction into swallow hole	Flow direction into swallow hole
	No flow measurement taken	Flow: 400 l/s
Water level elevation	n/a	1.79 mAOD
Additional	Terryland River discharges into or ca	in be fed by this spring / swallow
nformation	hole. The Feature contains three dis	
	where flow was visible discharging t	o ground during both field survey
	visits.	
Site photo		

Feature ID	K88
Feature type	Enclosed depression
Coordinates	531671, 727351
Source	Field Survey
Field survey date	22/10/2014
Field survey status	Confirmed
Water present	No
Additional	Approximate dimensions: 30m x 5m
Information	Elongated depression in an ESE WNW direction. The ESE wall is approx.
	4m high. The depression contains numerous trees.
Site photo	

Feature ID	К89	
Feature type	Cave (Cooper's Cave)	
Coordinates	531725, 727427	
Source	GSI Database: Well survey carried out by Bride Naughton GSI 1972. Results Found 1 Results	
Field survey date	22/10/2014	
Field survey status	Confirmed	
Water present	No	
Additional Information	Approx. 3m wide x 1 m high opening to cave	
Site photo		

Feature ID	К90
Feature type	Spring
Coordinates	531776, 727969
Source	GSI Database: Well survey carried out by Bride Naughton GSI 1972. Results Found 1 Results Found 1 Clear Karst Landforms Feature No: 11/21NEK030 Feature Name Null Easting: 131810 Northing: 227940 Townland: GLENANNIL County: GALWAY Grid Accuracy (metres): to within 20 m Stratigraphical Unit: BURREN LIMESTONE Lithology: Limestone, clean (>=90% CaCO3), bedded Comments: Data Source: Well survey carried out by B.Naughton GSI 1972.
Field survey date	21/10/2014
Field survey status	Not found
Water present	n/a
Additional	
Information	
Site photo	Not available

Feature ID	K92
Feature type	Well/spring
Coordinates	531781, 729453
Source	Field Survey
Field survey date	21/10/2014
Field survey status	Confirmed
Water present	Yes
	Electrical conductivity: 370 uS/cm
	Temperature: 11.1 °C
	pH: 7.61
Additional	Approximate dimension: 2m diameter
Information	Old well surrounded by stone wall
Site photo	

Feature ID	K94	
Feature type	Enclosed depression	
Coordinates	531814, 729415	
Source	Lidar:	

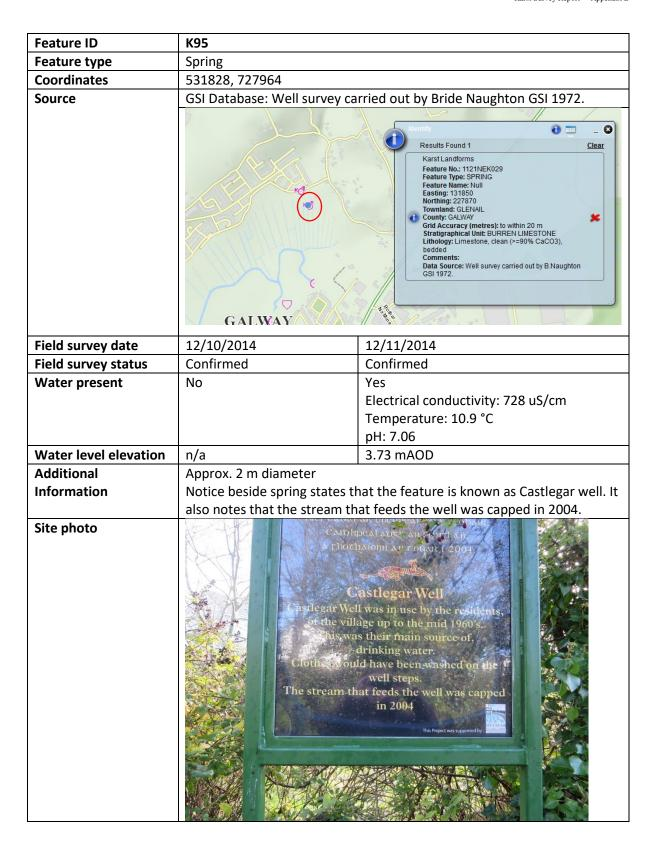




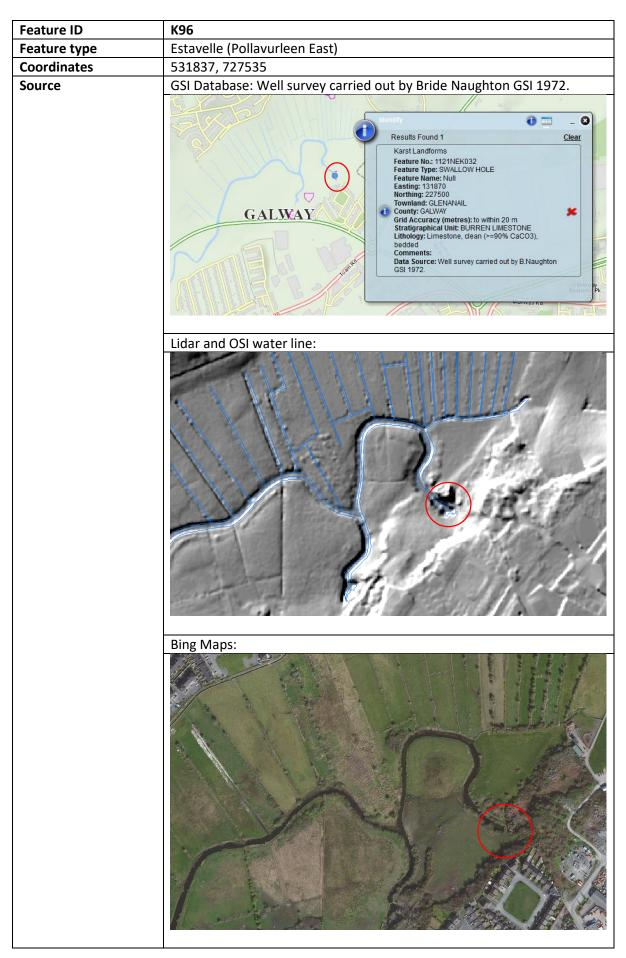
Field survey date	21/10/2014	
Field survey status	Confirmed	
Water present	No	
Additional	Approx. 15m diameter	
Information	Access inhibited due to cattle in field	

Site photo










alway County Council		N6 Galway City Ring F Karst Survey Report - Append
Field survey date	22/10/2014	12/11/2014
Field survey status	Confirmed	Confirmed
Water present	Yes	Yes
•	Electrical conductivity: 370 uS/cm	Electrical conductivity: 576 uS/cm
	Temperature: 11.3 °C	Temperature: 10.6 °C
	pH: 7.76	pH: 7.52
	Flow direction into swallow hole	Flow direction into swallow hole
	No flow measurement taken	Flow: 765 l/s
Water level elevation	n/a	1.77 mAOD
Additional	Terryland River discharges into or can be fed by this spring / swallow	
Information	hole.	




Feature ID	К97	
Feature type	Enclosed depression	
Coordinates	531945, 728372	
Source	Lidar:	






Field survey date	21/10/2014	12/11/2014
Field survey status	Confirmed	Confirmed
Water present	No	Yes
		Electrical conductivity: 219 uS/cm
		Temperature: 8.1 °C
		pH: 6.4
Elevation	n/a	Ground level in centre: 12.11 mAOD
measurements		Standing water: 12.17 mAOD (531947, 728372)
		& 12.22 mAOD (531934, 728379)
Additional	Approx 40 m diameter flat bottom depression. Soft muddy base.	
Information	Sides and base composed of subsoil. No seepages.	



Feature ID	K98	
Feature type	Enclosed Depression	
Coordinates	531924, 729321	
Source	Lidar:	





Field survey date	21/10/2014	
Field survey status	Confirmed	
Water present	No	
Additional	Approx. 3m diameter depression	
Information		

Site photos





Feature ID	К99	К99	
Feature type	Spring		
Coordinates	531963, 727732	531963, 727732	
Source	531963, 727732 Lidar:		
Field survey date	Bing Maps: Castlegan Village 21/10/2014 12/11/2014		
Field survey date			
Field survey status		Confirmed	
Water present	No	Yes Electrical conductivity: 995 uS/cm Temperature: 12 °C	

pH: 7.06

Drain leading from spring towards Terryland River

Flow not great enough for flow measurement

Additional

Information



Feature ID	K100
Feature type	Enclosed depression
Coordinates	532049, 729396
Source	Lidar:




Bing Maps:



Field survey date	21/10/2014
Field survey status	Confirmation/identification problem
Water present	n/a
Additional	Feature not found. Access hindered due to dense hazel scrub
Information	
Site photos	Not available

Feature ID	K104
Feature type	Enclosed depression
Coordinates	532465, 727750
Source	Lidar:



Bing Maps:



Field survey date	12/11/2014
Field survey status	Confirmed
Water present	No
Ground level	24.01 mAOD at base of depression
elevation	
Additional	Approx. dimensions: 3m diameter, 2m depth.
Information	Very steep sides. Likely to be an old dug well.



Feature ID	K106
Feature type	Spring
Coordinates	532878, 724776
Source	Lidar, Bing Maps, Google Maps, Aerial Photography
	Bing Maps:
Field survey date	13/11/2014
Field survey status	Confirmation/identification problem
Site photos	Not available

Feature ID	K107
Feature type	Spring
Coordinates	532985, 724939
Source	GSI Database: Well survey carried out by Bride Naughton GSI 1972.
	Beath Risa
Field survey date	13/11/2014
Field survey status	Confirmation/identification problem
Site photos	Not available

Feature ID	K112
Feature type	Enclosed Depression
Coordinates	533207, 725629
Source	Field Survey
Field survey date	13/11/2014
Field survey status	Confirmed
Water present	No
Additional	Approx. dimensions: 2 m diameter and 0.5 m depth
Information	Small depression in forest
Site photos	Not available

Feature ID	K122
Feature type	Enclosed depression
Coordinates	533536, 726925
Source	Lidar:
	Bing Maps:
Field survey date	14/11/2014
Field survey status	Confirmation/identification problem
Water present	No
Additional	Access issue due to dense coverage of vegetation
Information	
Site photos	Not available

Feature ID	K124
Feature type	Enclosed depression
Coordinates	533566, 726759
Source	Lidar:
	Bing Maps:
Field survey date	13/11/2014
Field survey status	Confirmation/identification problem
Water present	n/a
Additional	Access issue due to dense vegetation cover
Information	J and a second s
Site photos	Not available
- Completed	Troc drandore

Feature ID	K126
Feature type	Seepage
Coordinates	533644, 726504
Source	Field Survey
Field survey date	13/11/2014
Field survey status	Confirmed
Water present	Yes
	Electrical conductivity: 474 uS/cm
	Temperature: 10.4 °C
	pH: 7.38
Water level elevation	48.56 mAOD
Additional	Seepage in middle of field
Information	
Site photos	Seepage from down gradient:



Seepage from up gradient:



Feature ID K129 Feature type Seepage	
seepage	
Coordinates 533701, 726678	
Source Field Survey	
Field survey date 13/11/2014	
Field survey status Confirmed	
Water present Yes	
Electrical conductivity: 470 uS/cm	
Temperature: 11.2 °C pH: 7.68	
Water level elevation 55.95 mAOD	
	a. lov.
	y iow
Site photos	
会的"有效处理"的"大"等于"大"。	
	No.
CARLON CONTRACTOR OF THE ACTION OF THE ACTIO	
	170

Feature ID	K130
Feature type	Enclosed depression
Coordinates	533711, 726665
Source	Bing maps:
Field survey date	13/11/2014
Field survey status	Confirmed
Water present	Yes
	Electrical conductivity: 199 uS/cm
	Temperature: 7.1 °C
Elevation levels	pH: 8.13
Elevation levels	Base of enclosed depression: 54.74 mAOD Water level elevation: 55.01 mAOD
Additional	
Information	Enclosed depression filled with water from stream k314.
IIIIOIIIIauofi	



Feature ID	K131
Feature type	Enclosed depression
Coordinates	533815, 728265
Source	Lidar:
	Bing maps:
Field survey date	22/10/2014
Field survey status	
Water present	No
Additional	Approx. dimensions: 10m diameter and 1.5m depth

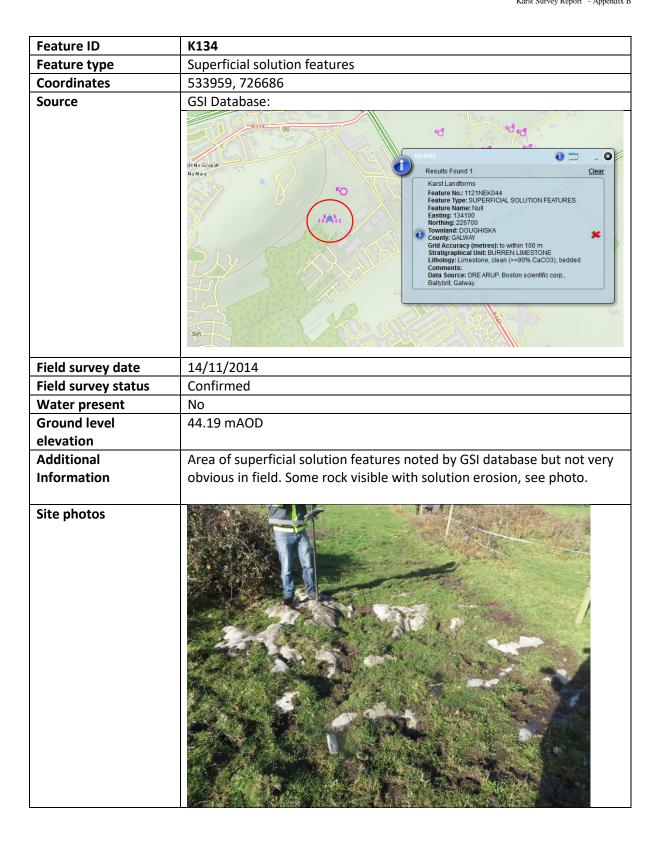
Information

Site photos



Feature ID	K132
Feature type	Enclosed depression
Coordinates	533886, 726657
Source	Lidar: Bing maps:
Field survey date	14/11/2014
Field survey status	Confirmed
Water present	Yes
	Electrical conductivity: 553 uS/cm
	Temperature: 11.5 °C
	pH: 7.27
Water elevation	46.03 mAOD
Additional	Initially identified in the desk study as a potential enclosed depression.
Information	Approx. 3m diameter pond.





Feature ID	K135
Feature type	Enclosed Depression
Coordinates	533959, 726688
Source	Field Survey
Field survey date	14/11/2014
Field survey status	Confirmed
Water present	Yes
Additional	Very shallow and wide depression.
Information	
Site photos	

Feature ID	K136
Feature type	Possible Spring
Coordinates	533980, 726321
Source	Lidar and OSI water line:
	Bing maps:
Field survey date	13/11/2014
Field survey status	Confirmation/identification problem
Water present	n/a
Additional	No springs at the location.
Information	
Site photos	Not available
אונים אווטנטא	INOL AVAIIANE

Feature ID	K140
Feature type	Flooded land (possible spring)
Coordinates	534085, 725198
Source	Field Survey
Field survey date	13/11/2014
Field survey status	Confirmed
Water present	Yes
Additional	Field with areas of flooding. A local informed that there were springs in
Information	the field.
Site photos	

Feature ID	K142
Feature type	Enclosed Depression
Coordinates	534166, 724582
Source	Field Survey
Field survey date	13/11/2014
Field survey status	Confirmed
Water present	No
Additional	
Information	
Site photos	

Feature ID	K143
Feature type	Spring
Coordinates	534185, 724619
Source	GSI Database: GSI Groundwater and karstification in mid- Galway,
	S.Mayo and N.Clare.
Field survey date	13/11/2014
Field survey status	Not found
Site photos	Not available

Feature ID	K145
	Enclosed Depression
Coordinates	534209, 724682
Coordinates Source	Enclosed Depression 534209, 724682 Lidar Bing maps
Field survey date	13/11/2014
Field survey status	Confirmed
Water present	No
Additional	Approx. 2 m in diameter and 1m deep
Information	



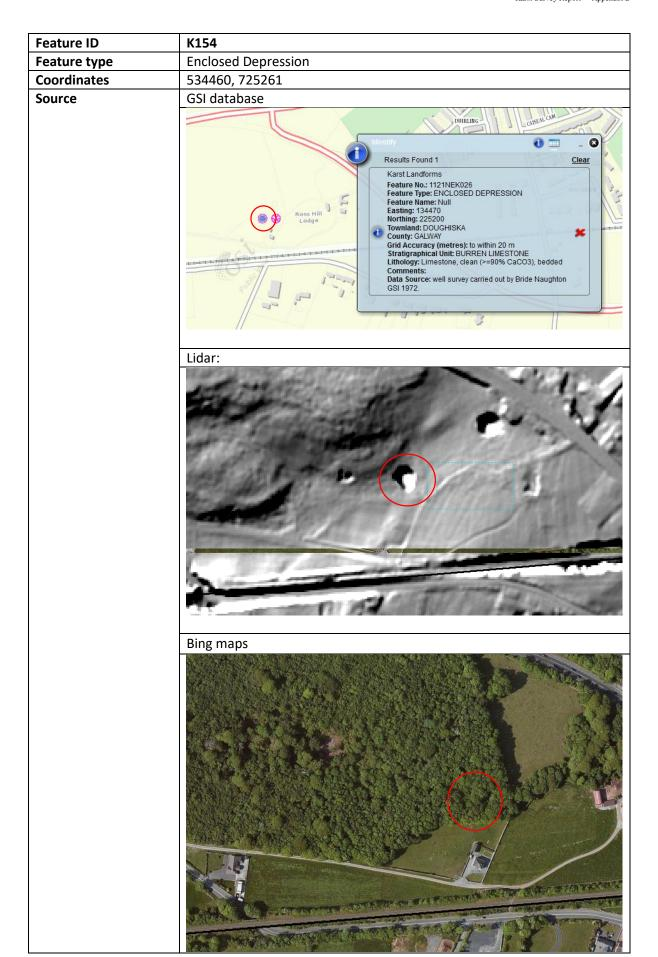
Feature ID	K147
Feature type	Spring
Coordinates	534254, 729385
Source	GSI database (Six inch map): Results Found 1 Results Found 1 Clear Karst Landforms Feature No: 1121NEK003 Feature Name: TOBERBRENAN Easting: 134390 Northing: 229320 Townland: POLLKEEN County: GALWAY Gird Accuracy (metres): to within 20 m Stratigraphical Unit: BURREN LIMESTONE Lithology: Limestone, clean (>=90% CaCO3), bedded Comments: Data Source: Six inch map.
Field survey date	22/10/2014
Field survey status	Not found
Water present	n/a
Additional	Cannot locate spring. The landowner noted that there has been mention
Information	of a spring in the field behind his house but he didn't know exactly
	where it is. He also mentioned that the area around his house and field
	to the south has flooded in the past so it is likely that the spring exists
	but is covered/buried.
Site photos	Not available

Feature type Enclosed Depression Coordinates 534393, 725257 Source Lidar: Bing maps	Feature ID	
Coordinates 534393, 725257 Source Lidar:		K151
Lidar:		
Bing maps	Source	Lidar: O O O O O O O O O O O O O
Bing maps A second of the sec		
		Bing maps
Field survey date 13/11/2014	Field survey date	13/11/2014
Field survey status Confirmed		
Water present No		
Additional Approx. 5m diameter, but not circular. Adjacent to K152.		
	Information	The second secon




Fasture ID	V4F2
Feature ID	K152
Feature type	Enclosed Depression
Coordinates	534397, 725257
Source	Lidar:
	Bing maps
Field survey date	13/11/2014
Field survey status	Confirmed
Water present	No
Additional Information	Approx. 7m diameter. Adjacent to K151

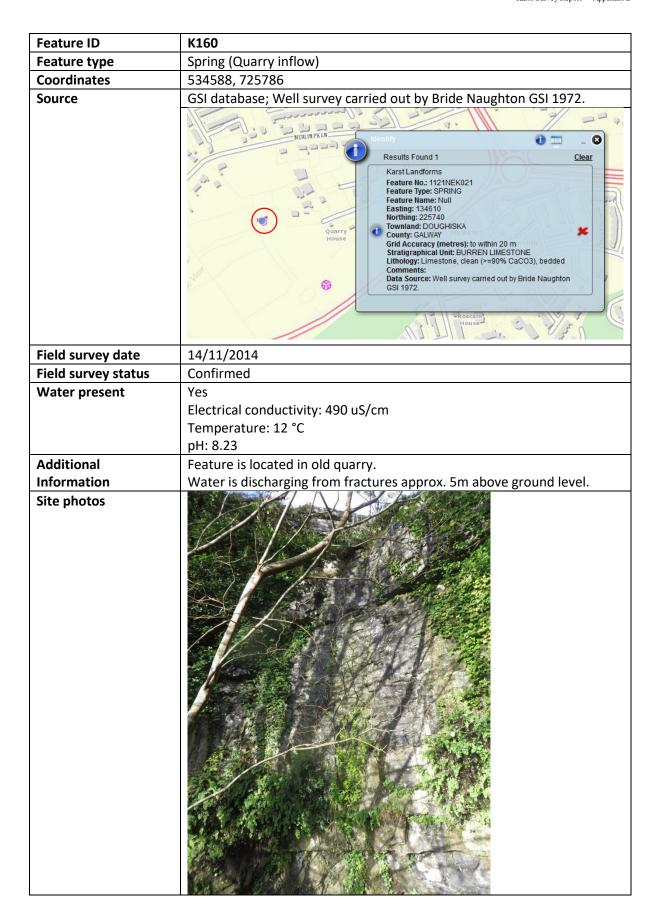





Feature ID	K158
Feature type	Spring
Coordinates	534481, 726554
Source	OSI water line and Bing map
Field survey date	14/11/2014
Field survey status	Confirmation/identification problem
Water present	n/a
Additional	Cannot locate, possible location beneath school building. Also, it could
Information	be a manmade drain, there is no spring noted at this location on the GSI
	database
Site photos	Not available




Field survey date	13/11/2014
Field survey status	Confirmed
Water present	No
Additional	Approx. dimensions: 30 m diameter 20 m deep.
Information	Contains waste
Site photos	Possible plug hole identified The state of





Feature ID	K161
Feature type	Spring
Coordinates	534625, 727169
Source	GSI database; Well survey carried out by Bride Naughton GSI 1972. Results Found 1 Clear
Field survey date	23/10/2014
Field survey status	Not found
Water present	n/a
Additional	During the field survey two local men were asked about springs in the
Information	Briarhill area. One man was not aware of any springs in the area. The
	other informed that there were a number of springs but that they were
	not in use any more and were likely covered up since the area was
	connected to the mains water supply. It is possible these were dug wells
Site photos	Spring not found.



Field survey date	14/11/2014
Field survey status	Confirmed
Water present	No
Ground level	Elevation within depression 13.39 mAOD. This is not the base of the
elevation	depression
Additional	Very large depression.
Information	Large part of enclosed depression is filled in with waste and material.
Site photos	

Feature ID	K164
Feature type	Enclosed depression
Coordinates	534706, 728396
Source	Lidar:
	Bing maps
Field survey date	22/10/2014
Field survey status	Confirmation/identification problem
Water present	n/a
Additional	Cannot locate. Dense vegetation
Information	
Site photos	Not available
	1 1 1

Feature ID	K165
Feature type	Enclosed depression
Coordinates	534715, 727838
Source	Lidar:
	Bing maps
Field survey date	22/10/2014
Field survey status	Confirmation/identification problem
Water present	n/a
Additional	Cannot locate due to dense vegetation
Information	
Site photos	Not available

Feature ID	K166
Feature type	Spring
Coordinates	534715, 727579
Source	GSI Database: Well survey carried out by Bride Naughton GSI 1972. Results Found 1 Karst Landforms Feature No.: 1121NEK038 Feature Plane: Null Easting: 134750 Northing: 227550 Townland: BREANLOUGHAUN County: GALWAY Grid Accuracy (metres): to within 20 m Stratigraphical Unit BURREN LIMESTONE Lithology: Limestone, clean (>=90% CaCO3), bedded Comments: Data Source: Well survey carried out by B.Naughton GSI 1972.
Field survey date	22/10/2014
Field survey status	Not found
Water present	n/a
Additional Information	Could not locate spring. Location is within a school. A man working in the school informed us that there is a spring to the left of the school
	entrance but it could not be located.
Site photos	Not available

Feature ID	K168
Feature type	Enclosed depression
Coordinates	534764, 728234
Source	Lidar
	Bing maps
Field survey date	22/10/2014
Field survey status	Confirmation/identification problem
Water present	n/a
Additional Information	Cannot confirm as vegetation is too dense to access exact location
Site photos	Not available

Feature ID	K169
Feature type	Enclosed depression
Coordinates	534784, 728290
Source	Lidar:
	Bing maps The state of the sta
Field survey date	22/10/2014
Field survey date Field survey status	Confirmation/identification problem
Water present	n/a
Additional	Cannot confirm as vegetation is too dense to access exact location
Information	Cannot confirm as vegetation is too defise to access exact location
	Not available
Site photos	Not available

Facture ID	V470
Feature ID	K170
Feature type	Well/enclosed depression
Coordinates	534787.19, 728293.49
Source	Field survey
Field survey date	22/10/2014
Field survey status	Confirmed
Water present	No
Additional	Dug well
Information	Approx. 3m diameter and 2m to base
	Base of well is covered in moss covered rocks
Site photos	


Feature ID	K172
Feature type	Enclosed depression
Coordinates	534791, 727078
Source	Lidar:
	Bing maps The state of the sta
Field survey date	23/10/2014
Field survey status	Confirmed
Water present	No
Additional	Very shallow depression
Information	



Feature ID	K173
Feature type	Spring
Coordinates	534843, 725787
Source	GSI Database: Well survey carried out by Bride Naughton GSI 1972.
	Results Found 1 Clear Karst Landforms Feature No.: 1121NEK024 Feature Type: SPRING Feature Name: Null Easting: 134900 Northing: 225750 Townland: DOUGHISKA County: GALWAY Grid Accuracy (metres): to within 20 m Stratigraphical Unit: BURREN LIMESTONE Lithology: Limestone, clean (>=90% CaCO3), bedded Comments: Data Source: Well survey carried out by Bride Naughton GSI 1972.
Field survey date	14/11/2014
Field survey status	Confirmed
Water present	Yes Electrical conductivity: 510 uS/cm Temperature: 9.7 °C pH: 7.88 Flow: 6.3 l/s
Water level elevation	25.22 mAOD
Additional	Spring discharges from under an old building.
Information	Spring and an area are are a same and
Site photos	



Feature ID	K174
Feature type	Enclosed depression
Coordinates	534854, 728406
Source	Lidar:



Bing maps



Field survey date	22/10/2014
Field survey status	Confirmation/identification problem
Water present	No
Additional	Appears to be dip in topography but cannot gain access due to dense
Information	vegetation
Site photos	Not available

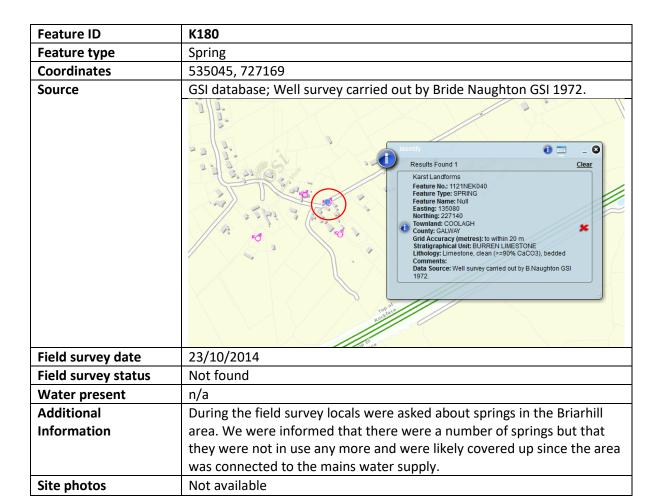
Feature type Coordinates 534857, 727168 Source Field survey Field survey date Field survey status Water present Additional Information Site photos Enclosed depression 534857, 727168 Site photos Enclosed depression 534857, 727168 Confirmed Confirmed No Additional Information Site photos	Feature ID	K175
SourceField surveyField survey date23/10/2014Field survey statusConfirmedWater presentNoAdditional InformationApprox. dimensions: 20m diameter, 2m depth		Enclosed depression
Field survey date 23/10/2014 Field survey status Confirmed Water present No Additional Approx. dimensions: 20m diameter, 2m depth	Coordinates	
Field survey date 23/10/2014 Field survey status Confirmed Water present No Additional Approx. dimensions: 20m diameter, 2m depth Information	Source	Field survey
Field survey statusConfirmedWater presentNoAdditional InformationApprox. dimensions: 20m diameter, 2m depth	Field survey date	
Water presentNoAdditionalApprox. dimensions: 20m diameter, 2m depthInformationApprox. dimensions: 20m diameter, 2m depth		
Additional Approx. dimensions: 20m diameter, 2m depth Information		No
Information		Approx. dimensions: 20m diameter, 2m depth
Site photos	Information	
	Site photos	

Feature ID	K176
Feature type	Spring
Coordinates	534865, 727079
Source	GSI database; Well survey carried out by Bride Naughton GSI 1972. Results Found 1 Karst Landforms Feature No: 1121NEK042 Feature Type: SPRING Feature Name: Null Easting: 134900 Northing: 227050 Northing: 227050 Townland: COOLAGH County: GALWAY Grid Accuracy (metres): to within 20 m Stratigraphical Unit: BURREN LIMESTONE Lithology: Limestone, clean (>=90% CaCO3), bedded Comments: Data Source: Well survey carried out by B Naughton GSI 1972.
Field survey date	23/10/2014
Field survey status	Not found
Water present	n/a
Additional	During the field survey locals were asked about springs in the Briarhill
Information	area. We were informed that these were old disused wells that were
	covered up since the area was connected to the mains water supply.
Site photos	Not available

Feature ID	K178
Feature type	Spring
Coordinates	534985, 727189
Source	GSI database; Well survey carried out by Bride Naughton GSI 1972. Results Found 1 Karst Landforms Feature No.: 1121NEK039 Feature Nmm: Null Easting: 135020 Northing: 227160 Townland: COOLAGH County GALWAY Grid Accuracy (metres): to within 20 m Stratigraphical Unit: BURREN LIMBESTONE Lithology: Limstone, clean (>=90% CaCO3), bedded Comments: Data Source: Well survey carried out by B Naughton GSI 1972.
Field survey date	23/10/2014
Field survey status	Not found
Water present	n/a
Additional	During the field survey locals were asked about springs in the Briarhill
Information	area. We were informed that there were a number of springs but that
	they were not in use any more and were likely covered up since the area was connected to the mains water supply.
Site photos	Not available

Feature ID	K179
Feature type	Enclosed depression
Coordinates	534990, 727121
Source	Field survey
Field survey date	23/10/2014
Field survey status	Confirmed
Water present	No
Additional	Approx. dimensions: 20m diameter semicircle. Shallow
Information	
Site photos	





N6 Galway City Ring Road Karst Survey Report - Appendix B

Feature ID	K181
Feature type	Spring
Coordinates	535074.86, 727088.79
Source	GSI database; Well survey carried out by Bride Naughton GSI 1972. Results Found 1 Results
Field survey date	23/10/2014
Field survey status	Not found
Water present	n/a
Additional	During the field survey locals were asked about springs in the Briarhill
Information	area. We were informed that there were a number of springs but that
	they were not in use any more and were likely covered up since the area
	was connected to the mains water supply.
Site photos	Not available

Feature ID	K182
Feature type	Spring
Coordinates	535092.48, 724857.76
Source	OSI Historic 6" Map
Field survey date	14/11/2014
Field survey status	Confirmed
Water present	Yes
	Electrical conductivity: Outside instrument range Temperature: 11.5 °C pH: 7.34
Additional	Flow from spring too wide to measure. Flow discharges directly to sea
Information	
Site photos	



Feature ID	K184
Feature type	Spring
Coordinates	535325, 728328
Source	GSI database; Well survey carried out by Bride Naughton GSI 1972.
	Results Found 1 Karst Landforms Feature No.: 1121NEK034
	Feature Type: SPRING Feature Name: Null Easting: 135360 Northing: 228300 Townland: BALLINTEMPLE County: GALWAY Grid Accuracy (metres): to within 20 m Stratigraphical Unit: BURREN LIMESTONE Lithology: Limestone, clean (>=90% CaCO3), bedded Comments: Data Source: Well survey carried out by B.Naughton of the GSI 1972.
Field survey date	12/11/2014
Field survey status	Not found
Water present	n/a
Additional	Could not locate spring
Information	
Site photos	Not available

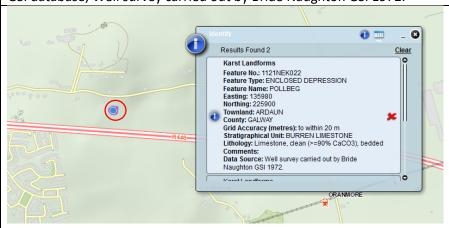
Feature ID	K189
Feature type	Spring
Coordinates	535443, 728233
Source	GSI database; Well survey carried out by Bride Naughton GSI 1972.
	Results Found 1 Clear Karst Landforms Feature No.: 1121NEK037 Feature Spring Feature Name: Null Easting: 135400 Northing: 228180 Townland: BALLINTEMPLE County: GALWAY Grid Accuracy (metres): to within 20 m Stratigraphical Unit: BURREN LIMESTONE Lithology: Limestone, clean (>=90% CaCO3), bedded Comments: Data Source: Well survey carried out by B.Naughton GSI 1972.
Field survey date	12/11/2014
Field survey status	Confirmed
Water present	Yes
	Electrical conductivity: 662 uS/cm
	Temperature: 8.9 °C
	pH: 7.52
Water level elevation	26.84 mAOD (approx.)
	Elevation taken at ground level beside the spring (27.34 mAOD). Spring
	water level approx. 0.5 m below ground level.
Additional	Approx. 3m diameter
Information	Fenced area with briars and vegetation.
Site photos	Not available

Feature ID	K190
Feature type	Spring
Coordinates	535445, 728328
Source	GSI database; Well survey
	BROCKAGH Results Found 1 Clear Karst Landforms Feature No: 1121NEK03 Feature Type: SPRING Feature Name: Null Easting: 135430 Northing: 228220 Townland: BALLINTEMPLE Comp: CALVE Unknown Stratigraphical Unit: BURREN LI Lithology: Limestone Comments: Data Source: Well surv
Field survey date	12/11/2014
Field survey status	Confirmation/identification problem
Water present	n/a
Additional	Cannot access field
Information	
Site photos	Not available

Feature ID	K192
Feature type	Spring
Coordinates	535471, 728311
Source	GSI database; Well survey carried out by Bride Naughton GSI 1972.
	Results Found 1 Results Found 1 Clear Karst Landforms Feature No.: 1121NEK035 Feature No.: 1121NEK0
	VLOUGHAUN
Field survey date	12/11/2014
Field survey status	Not found
Water present	n/a
Additional	Cannot locate
Information	
Site photos	Not available

Feature ID	K193
Feature type	Enclosed depression
Coordinates	535482, 727051
Source	Field survey
Field survey date	17/11/2014
Field survey status	Confirmed
Water present	No
Additional	Approx. 30m diameter depression cut in half by M6 motorway
Information	

Feature ID	K198
Feature type	Enclosed depression
Coordinates	535953, 725945
Source	GSI database: Well survey carried out by Bride Naughton GSI 1972.



Lidar:



Bing maps:



Field survey date	18/11/2014
Field survey status	Confirmed
Water present	Yes
	No water quality analysis recorded
Additional	Farmer noted that the depression fills with water
Information	
Site photos	

Feature ID	K199
Feature type	Enclosed depression
Coordinates	536026, 725583
Source	Lidar:
	Bing maps:
Field survey date	18/11/2014
Field survey status	Confirmation/identification problem
Water present	n/a
Additional Information	Access inhibited due to thick vegetation
Site photos	Not available
Site hilotos	INOU AVAIIANIE

Feature ID	K201
Feature type	Enclosed depression
Coordinates	536027, 725739
Source	Field survey
Field survey date	18/11/2014
Field survey status	Confirmed
Water present	No
Ground level	29.92 mAOD at base of enclosed depression
elevation	
Additional	Approximate dimensions: 2 m diameter less than 1 m depth
Information Site photos	

Feature ID	K202
Feature type	Enclosed depression
Coordinates	536033, 726313
Source	Field survey
Field survey date	23/11/2014
Field survey status	Confirmed
Water present	No
Additional	Very shallow enclosed depression
Information	Approx. 20m diameter
Site photos	

Feature ID	K203
Feature type	Enclosed depression
Coordinates	536033, 725740
Source	Field survey
Field survey date	18/11/2014
Field survey status	Confirmed
Water present	No
Ground level	29.44 mAOD
elevation	
Additional	Small enclosed depression
Information	Approximate dimensions: 5m x 2 m less than 1 m deep
Site photos	





Feature ID	K204
Feature type	Enclosed depression
Coordinates	536046, 726864
Source	Lidar:
	Bing maps:
Field survey date	17/11/2014
Field survey status	Confirmation/identification problem
Water present	n/a
Additional	Covered by vegetation.
Information	
Site photos	Not available

Feature ID	K205
Feature type	Enclosed depression
Coordinates	536055, 725532
Source	Lidar:
	Bing maps:
Field survey date	18/11/2014
Field survey status	Confirmation/identification problem
Water present	n/a
Additional	Access issue due to thick vegetation
Information	
Site photos	Not available

Field survey date Field survey status Water present N/A Additional Access issue due to thick vegetation Fiscal survey date Field survey status N/A Additional Access issue due to thick vegetation	Feature ID	K206
Coordinates Source Lidar: Bing maps: Bing waps: Field survey date Field survey status Confirmation/identification problem N/a N/a N/a Field survey status Confirmation/identification problem N/a	Feature type	Enclosed depression
Field survey date Field survey status Confirmation/identification problem n/a		
Bing maps: Field survey date 23/10/2014		
Field survey date Field survey status Water present Field survey tatus Field survey status Field survey status	Jource	
Field survey statusConfirmation/identification problemWater presentn/a		Bing maps:
Field survey statusConfirmation/identification problemWater presentn/a		
Water present n/a		
Additional Access issue due to thick vegetation		
	Additional	Access issue due to thick vegetation

Not available

Information
Site photos

Feature ID	K207
Feature type	Enclosed depression
Coordinates	536095, 726205
Source	Bing maps:
Field survey date	23/10/2014
Field survey status	Confirmation/identification problem
Water present	n/a
Additional	Access issue due to thick vegetation
Information	Not available

Feature ID	K208
Feature type	Enclosed depression
Coordinates	536099, 725516
Source	Lidar:
	Bing maps:
Field survey date	18/11/2014
Field survey status	Confirmation/identification problem
Water present	n/a
Additional	Access issue due to thick vegetation
Information	
Site photos	Not available

Feature ID	K209
Feature type	Enclosed depression
Coordinates	536101, 726363
Source	Lidar: O
	Bing maps:
Field survey date	23/10/2014
Field survey status	Confirmation/identification problem
Water present	n/a
Additional	Access issue due to thick vegetation
Information	
Site photos	Not available

Feature ID	K210
Feature type	Spring
Coordinates	536114, 725968
Source	Results Found 1 Karst Landforms Feature No.: 1121NEK023 Feature Type: SPRING Feature Name: POLLBEG Easting: 135980 Northing: 225900 Townland: ARDAUN County: GALWAY Grid Accuracy (metres): to within 20 m Stratugraphical unit: BURREN LIMESTONE Lithloogy: Limestone, clean (>= 90% CaCO3), bedded Comments: Data Source: Well survey carried out by Bride Naughton of the GSI 1972.
	Lidar:
Field survey date	18/11/2014
Field survey status	Confirmed
Water present	Yes Electrical conductivity: 704 uS/cm Temperature: 9.8 °C pH: 7.88
Water level elevation	26.37 mAOD
Additional	The spring is at the base of a depression. The ground is very soft and
Information	covered in vegetation. Water is present, however due to the low water

levels and vegetation flow not measurable. The spring discharge area is approx. 20 m diameter.

The landowner lives in the house across the road and informed us that the spring has been used in the past as the drinking water supply but is currently not in use.

Site photos






Feature ID	K211
Feature type	Superficial solution features
Coordinates	536119, 726817
Source	GSI Database:
	Results Found 1 Clear Karst Landforms Feature No.: Feature Pype: SUPERFICIAL SOLUTION FEATURES Feature Hame: Null Easting: 136162.0622 Northing: 226846.3762 Townland: ARDAUN County: GALWAY Grid Accuracy (metres): Unknown Stratigraphical Unit: Null Lithology: Null Comments: Data Source:
Field survey date	17/11/2014
Field survey status	Confirmed
Water present	No
Additional	Superficial solution features. Not very obvious. Some bumps etc in
Information	ground surface and exposed rock
Site photos	Not available

Feature ID	K212
Feature type	Enclosed Depression
Coordinates	536121, 726370
Source	Lidar:
Field survey date	23/10/2014
Field survey status	Confirmation/identification problem
Water present	No
Additional Information	Could not locate due to dense vegetation cover in the area
Site photos	Not available

Feature ID	K213
Feature type	Enclosed Depression
Coordinates	536132, 726003
Source	Field survey
Field survey date	18/11/2014
Field survey status	Confirmed
Water present	No
Additional	Approx. dimensions: 20 m diameter.
Information	The depression may contain some fill or modification
Site photos	

Feature ID	K214
Feature type	Enclosed Depression
Coordinates	536149, 726234
Source	Lidar:



Bing maps



Field survey date	23/10/2014
Field survey status	Confirmation/identification problem
Water present	No
Additional	Could not locate due to dense vegetation cover in the area
Information	
Site photos	Not available

Feature ID	K215
Feature type	Enclosed Depression
Coordinates	536157, 725528
Source	Field survey
Field survey date	18/11/2014
Field survey status	Confirmed
Water present	No
Ground level	25.14 mAOD
elevation	
Additional	Very shallow depression
Information	Approx. dimensions: 5 m diameter and less than 0.5 m depth
Site photos	Not available

Feature ID	K216
Feature type	Enclosed Depression
Coordinates	536177, 726351
Source	Lidar:
	Bing maps
Field survey date	18/11/2014
Field survey status	Confirmation/identification problem
Water present	No
Additional	Could not locate due to heavily vegetated area
Information	
Site photos	Not available
•	1

Feature ID	K218
Feature type	Enclosed Depression
Coordinates	536381, 726690
Source	Lidar:
	Bing maps
Field comes date	17/11/2014
Field survey date	17/11/2014
Field survey status	Confirmation/identification problem
Water present	No
Additional	Access issue due to dense vegetation
Information	
Site photos	Not available

Feature ID	K222
Feature type	Superficial solution features
Coordinates	536701, 726721
Source	Lidar:
	Results Found 1 Clear Karst Landforms Feature No.: Feature Nype: SUPERFICIAL SOLUTION FEATURES Feature Name: Null Easting: 136736.0694 Northing: 226802.3161 Townland: GARRAUN NORTH County: GALWAY Grid Accuracy (metres): Unknown Stratigraphical Unit: Null Lithology: Null Comments: Data Source:
Field survey date	17/11/2014
Field survey status	Confirmed
Water present	No
Additional	Superficial solution features. Small shallow dips and small patches of
Information	outcrop.
Site photos	

Feature ID	K223
Feature type	Enclosed Depression
Coordinates	536722,726303
Source	Lidar:
	Bing maps
Field survey date	17/11/2014
Field survey status	Confirmation/identification problem
Water present	No
Additional	Access issue, bull in field.
Information	
Site photos	Not available

Feature ID	K328
Feature type	Enclosed Depression
Coordinates	533456,727562
Source	Bing maps
	Bothar na Dtrea
Field survey date Field survey status	Identified by Galway Racecourse
Water present	No
Additional	Feature not visited
Information	
Site photos	Not available